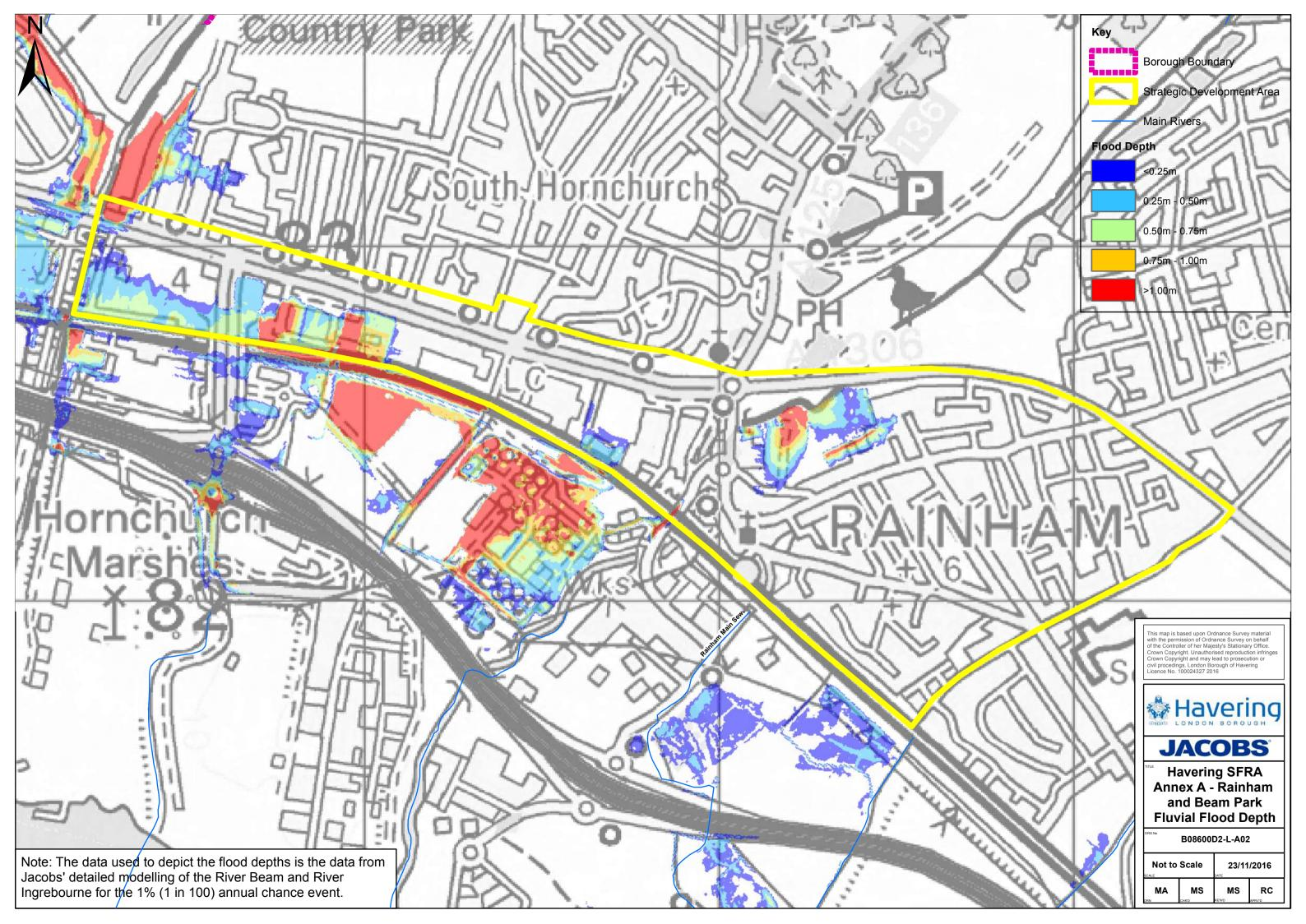
Note:

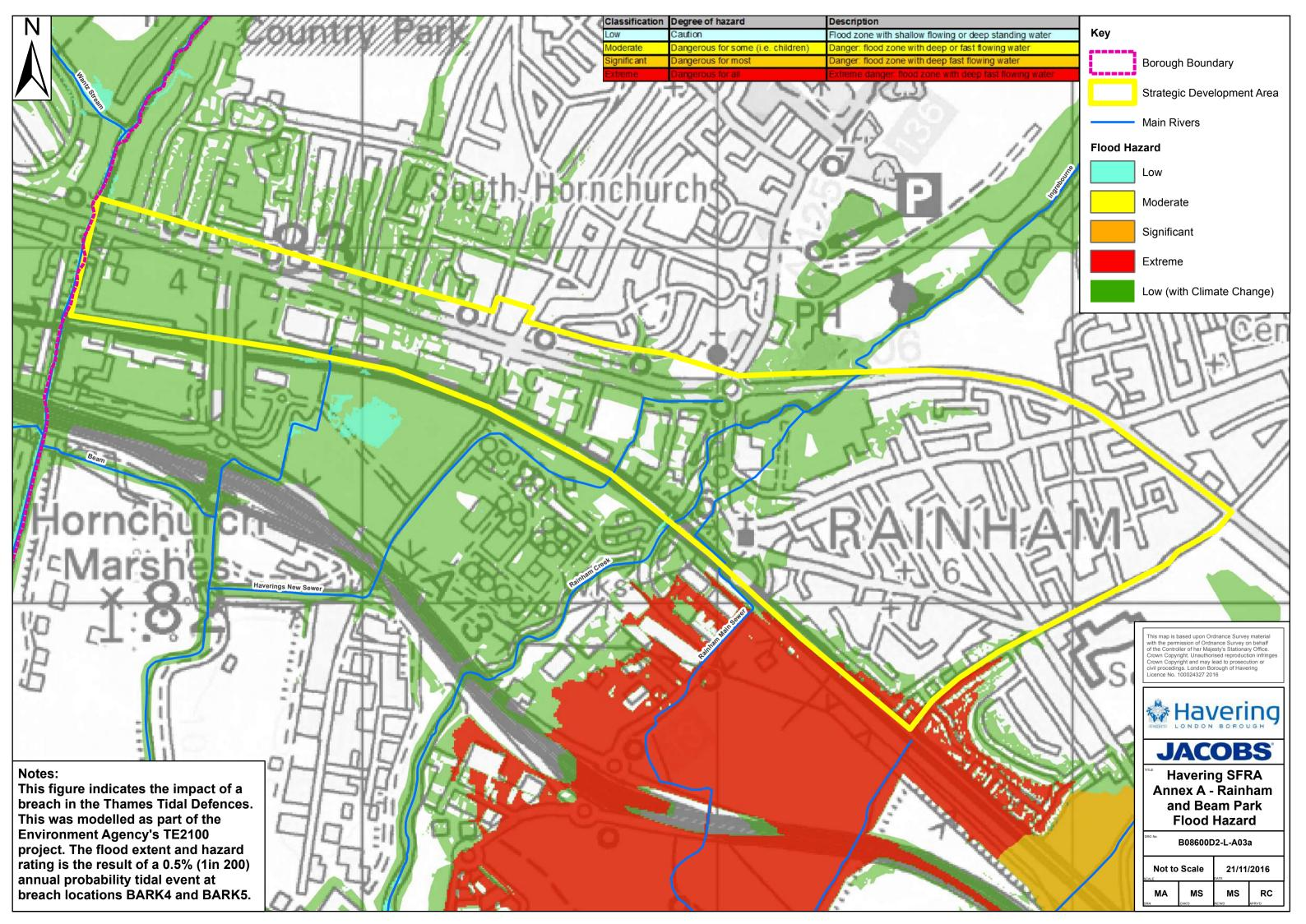
lars

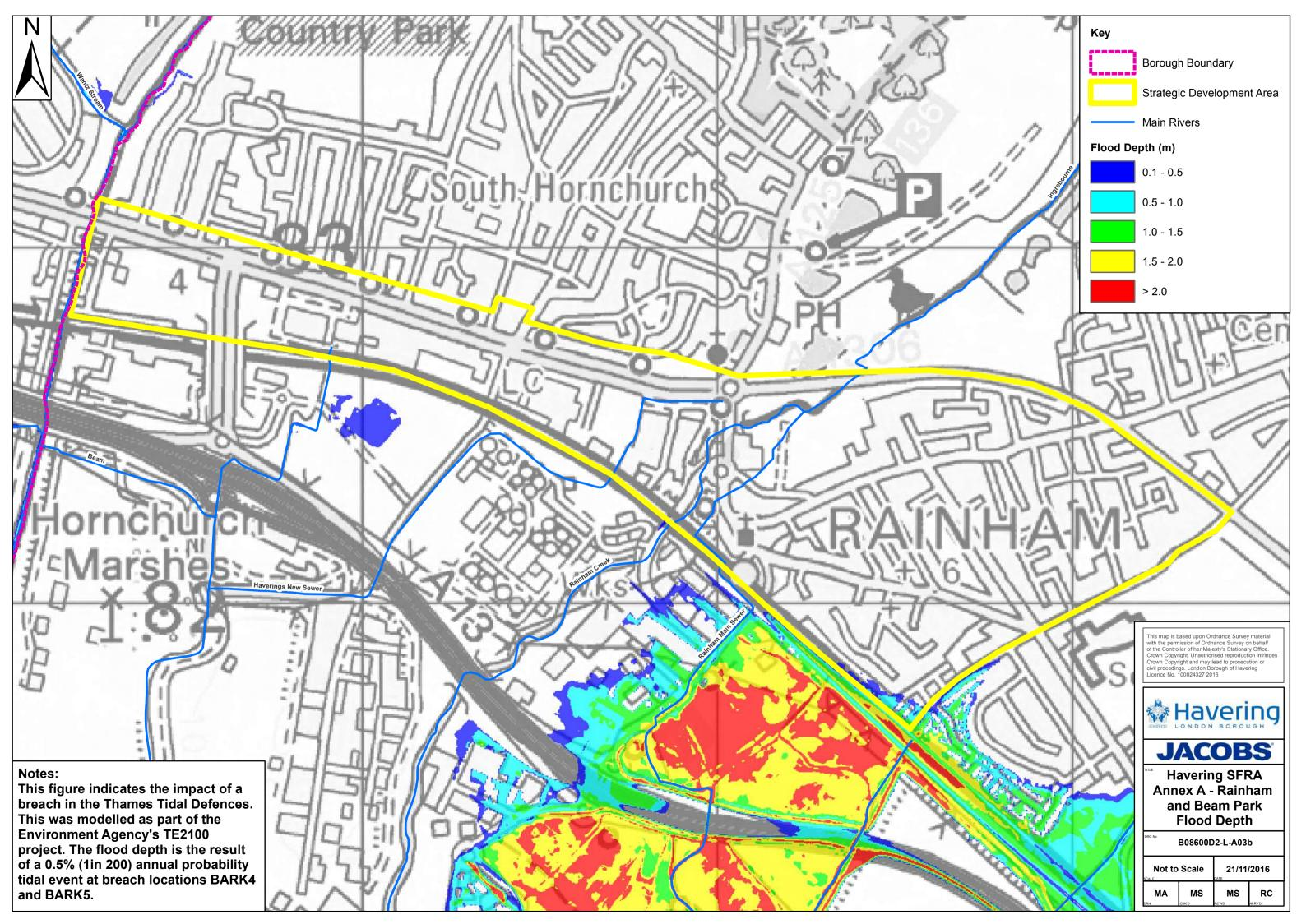
 In accordance with the National Planning Practice Guidance existing solid buildings within Flood Zone 3b (functional floodplain) should be treated as being within Flood Zone 3a. Additionally areas identified as FZ3b but protected by existing defences or infrastructure should also be treated as FZ3a.
Flood Zone 3b has been based on two sources: the 5% AEP flood extent outlines from the Black's Brook, BIM and Mardyke models or the 'High' NaFRA classification for Emerson Park Stream, Paines Brook and Weald Brook orne

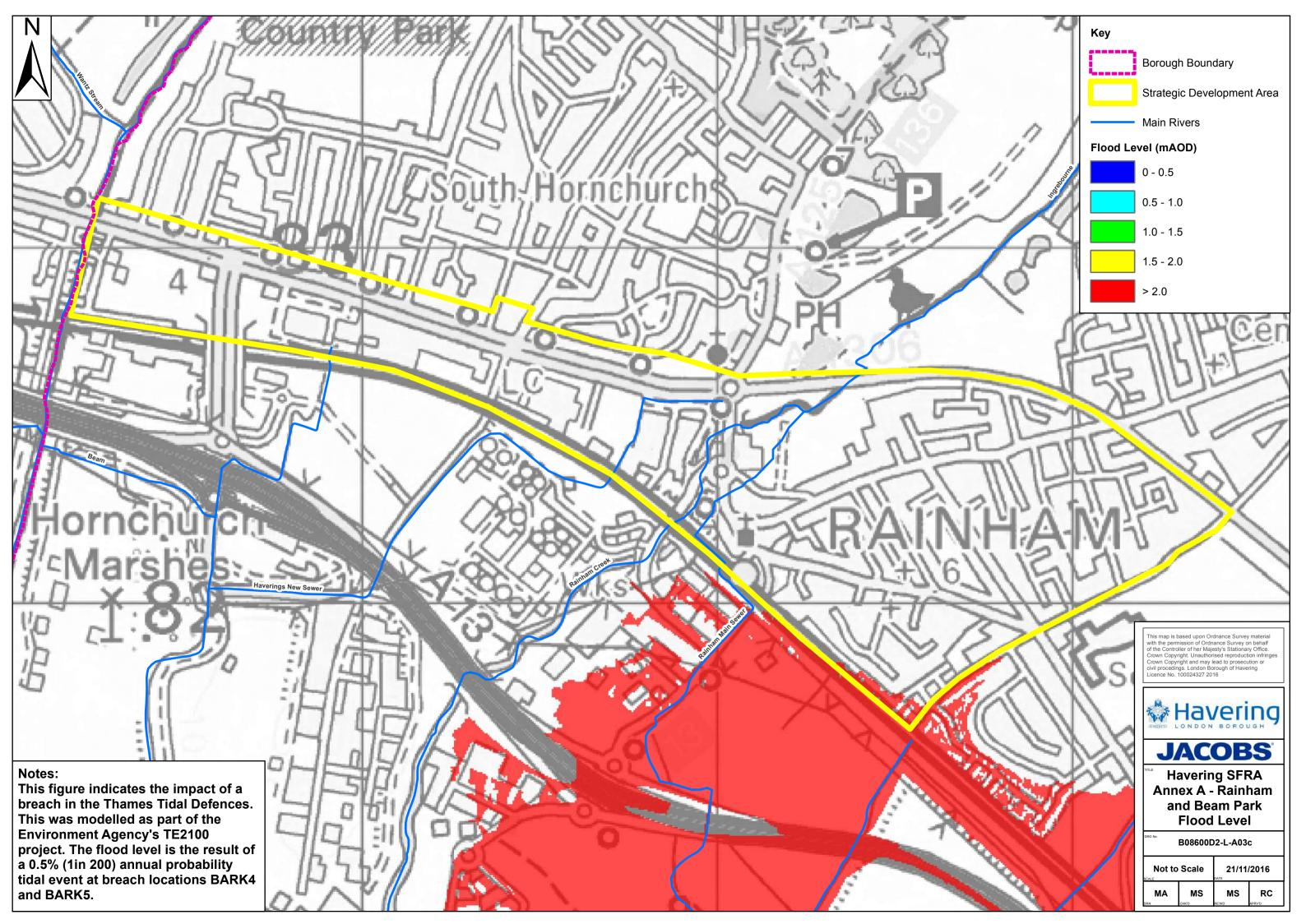
nurc

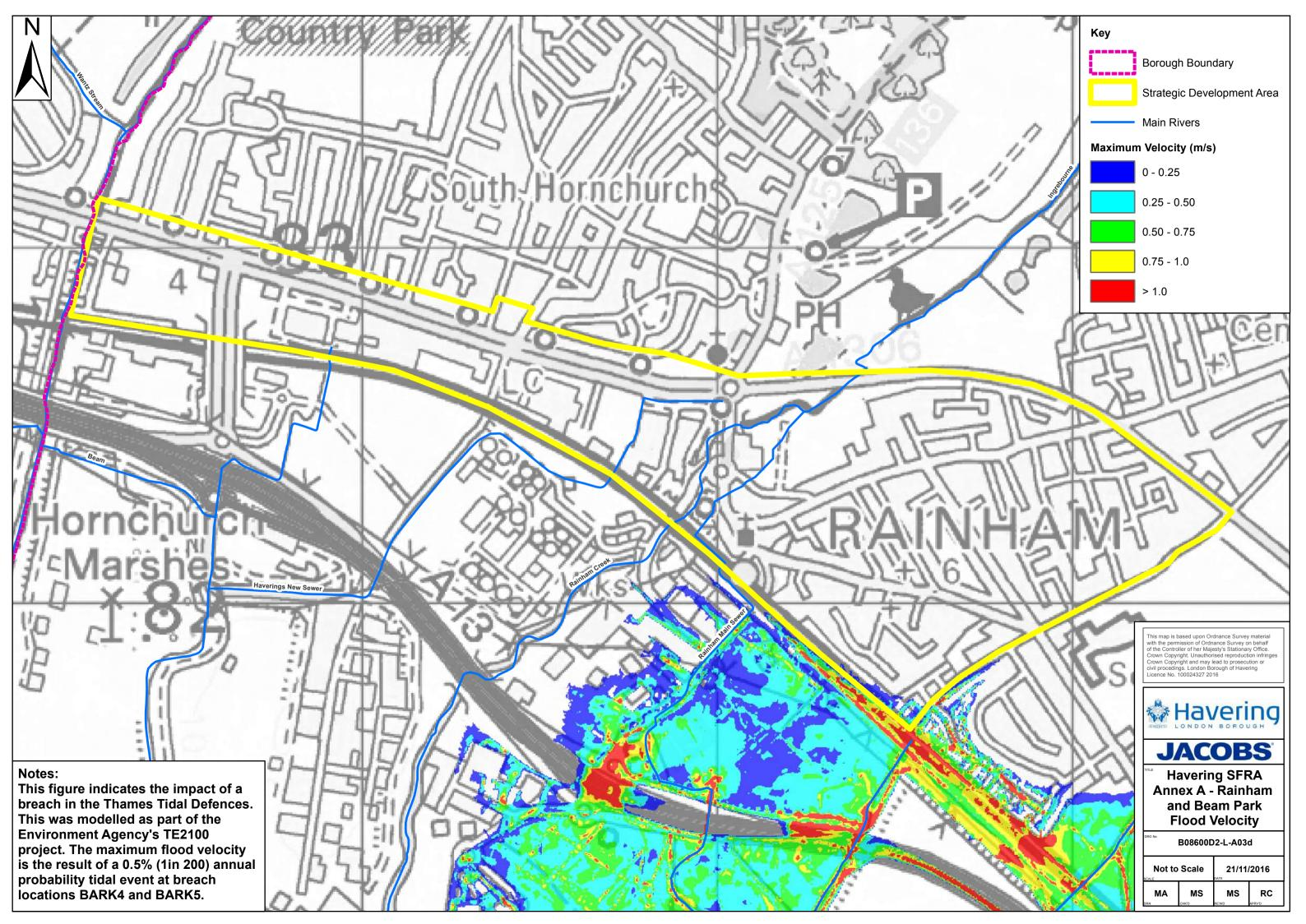


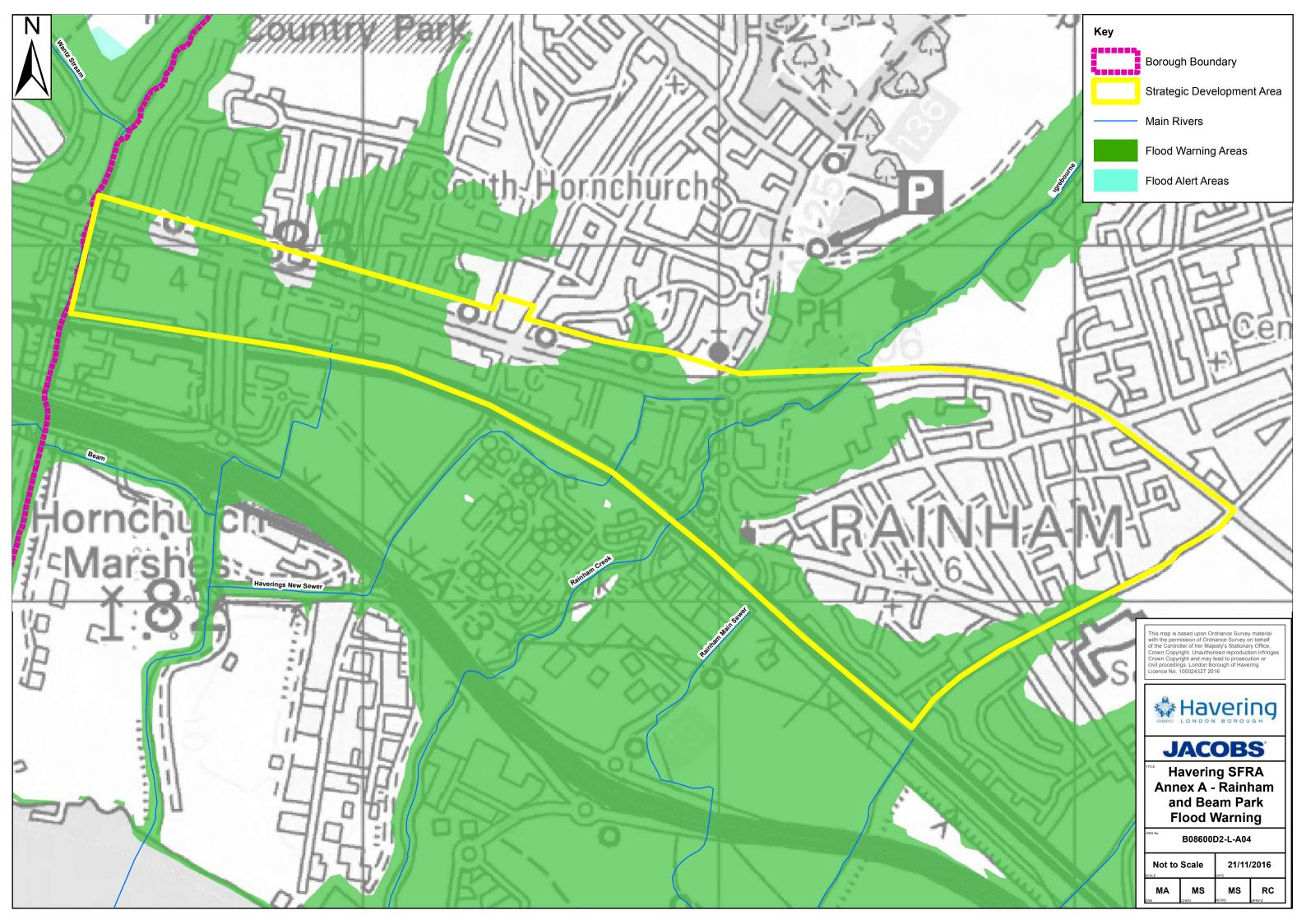


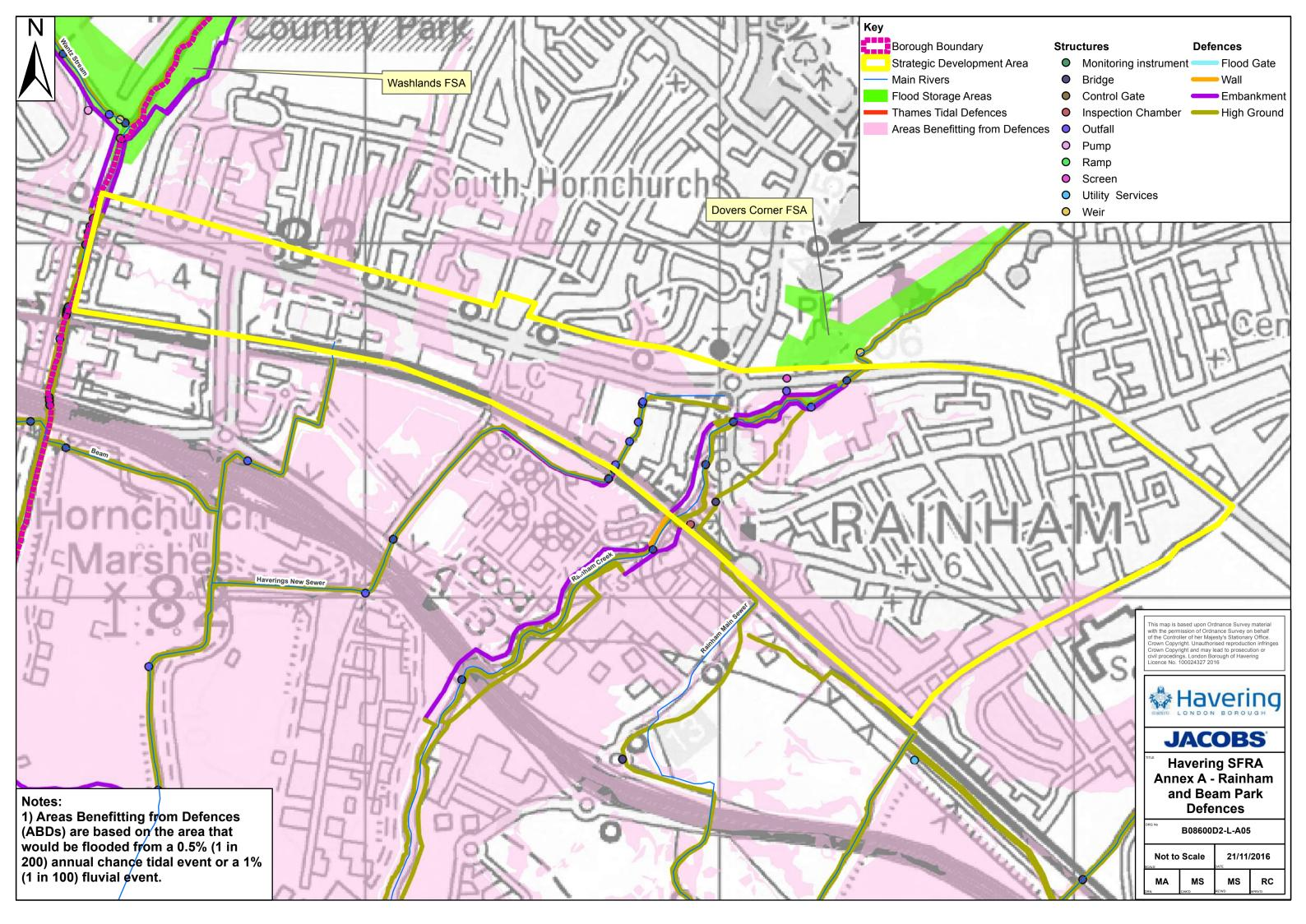


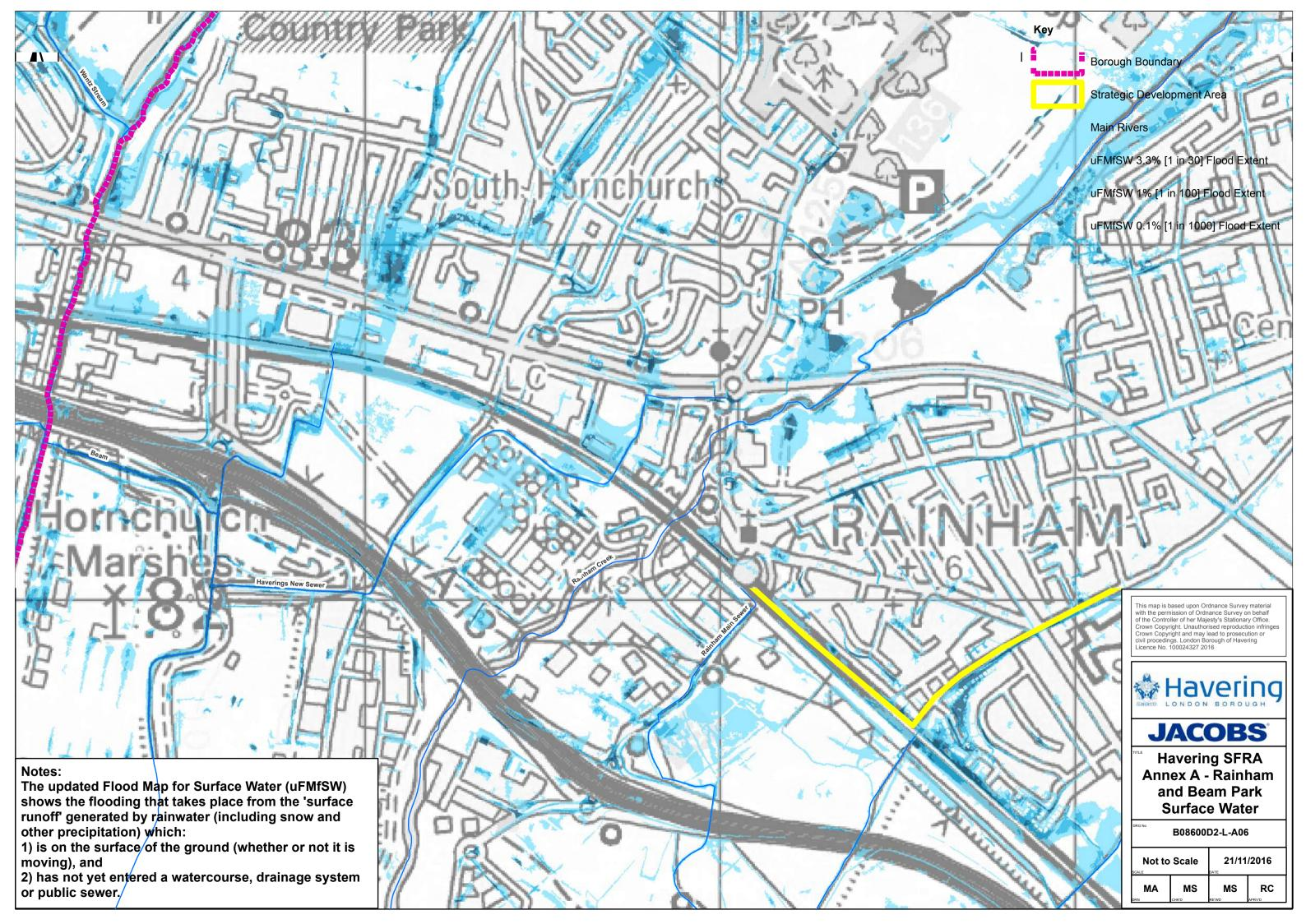


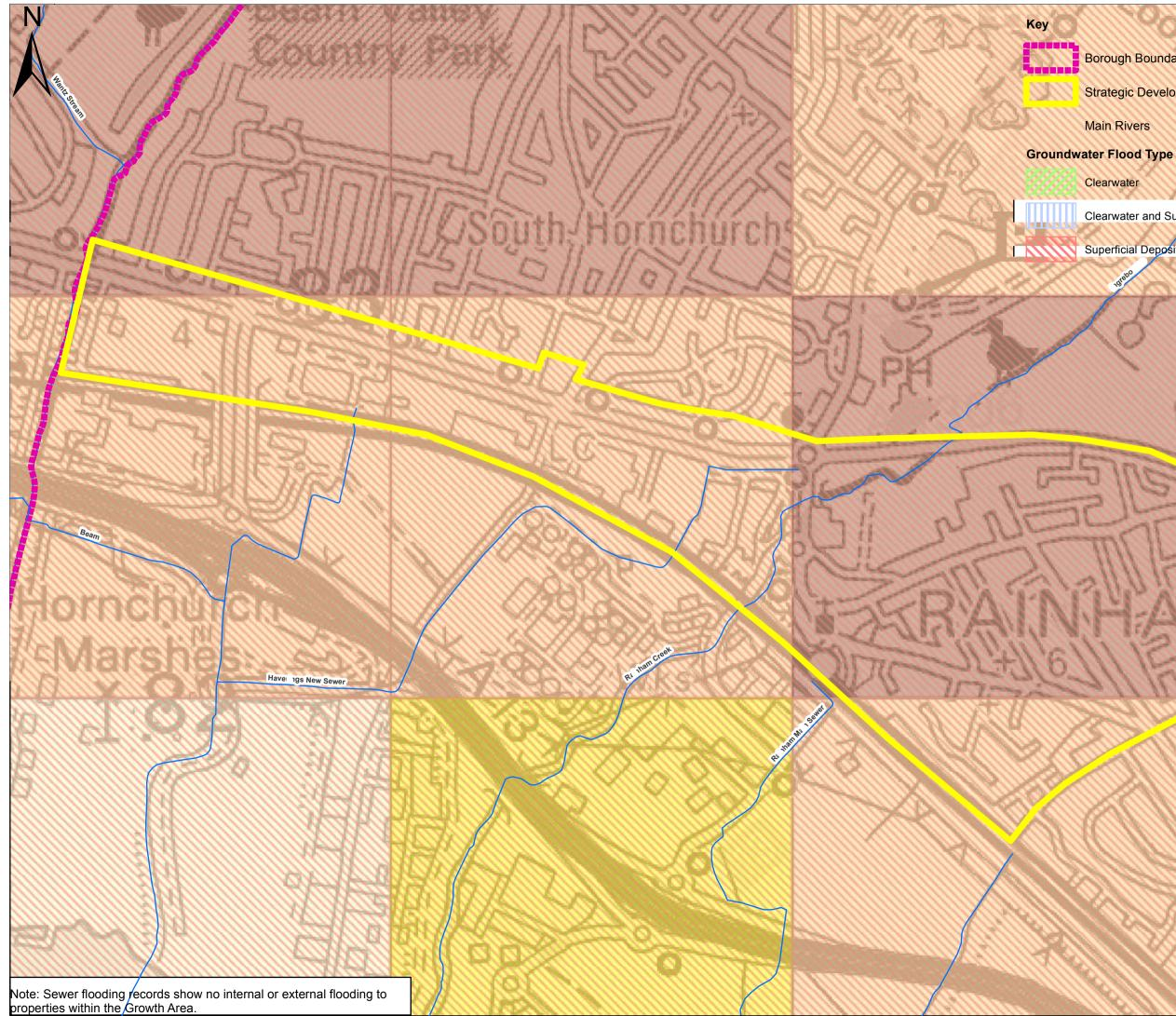












- Borough Boundary
- Strategic Development Area
- Main Rivers

greb

- Clearwater and Superficial Deposits
- Superficial Deposits

- Proportion of Square at Risk
 - < 25%
 - >= 25% <50%
 - >= 50% <75%
 - >= 75%

This map is based upon Ordnance Survey material with the permission of Ordnance Survey on behalf of the Controller of her Majesty's Stationary Office. Crown Copyright. Unauthorised reproduction infringr Crown Copyright and may lead to prosecution or civil procedings. London Borough of Havering Licence No. 100024327 2016

